





This report compares shipping in the Arctic in 2013 and 2019.

But, where is the Arctic?

Neither PAME nor the Arctic Council have established a single use definition of the Arctic



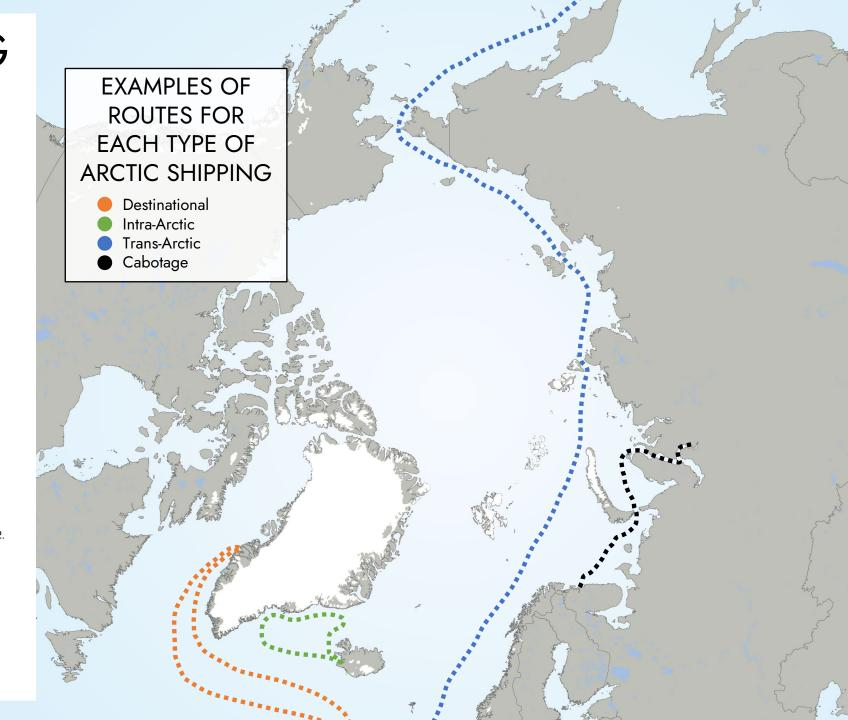
ARCTIC SHIPPING

PAME's 2009 Arctic Marine Shipping Assessment (AMSA) Report identified four types of Arctic Shipping:

- <u>Destinational transport</u>, where a ship sails to the Arctic, performs some activity in the Arctic, and sails south.
- Intra-Arctic transport, a voyage or marine activity that stays within the general Arctic region and links two or more Arctic States.
- <u>Trans-Arctic transport</u> or navigation, voyages which are taken across the Arctic Ocean from Pacific to Atlantic Oceans or
- vice versa.
 <u>Cabotage</u>, to conduct trade or engage in marine transport in coastal waters between ports within an Arctic State.

PAME: AMSA 2009 Report. Page 12.

Arctic shipping refers to all shipping activities within the area in question, unless otherwise stated.



This report uses the geographic definition of the Arctic contained in the International Code for Ships Operating in Polar Waters (Polar Code) — The Polar Code area.

The Polar Code defines Arctic waters as the area in the figure.

Most larger ships that operate in this area must comply with the Polar Code.




Arctic Ship Traffic Data

All data in this report is from PAME's Arctic Ship Traffic Data (ASTD) System.

PAME's Arctic Ship Traffic Data (ASTD) System has been developed in response to a growing need to collect and distribute accurate, reliable, and up-to-date information on shipping activities in the Arctic. The ASTD System was launched in February 2019.

www.astd.is.





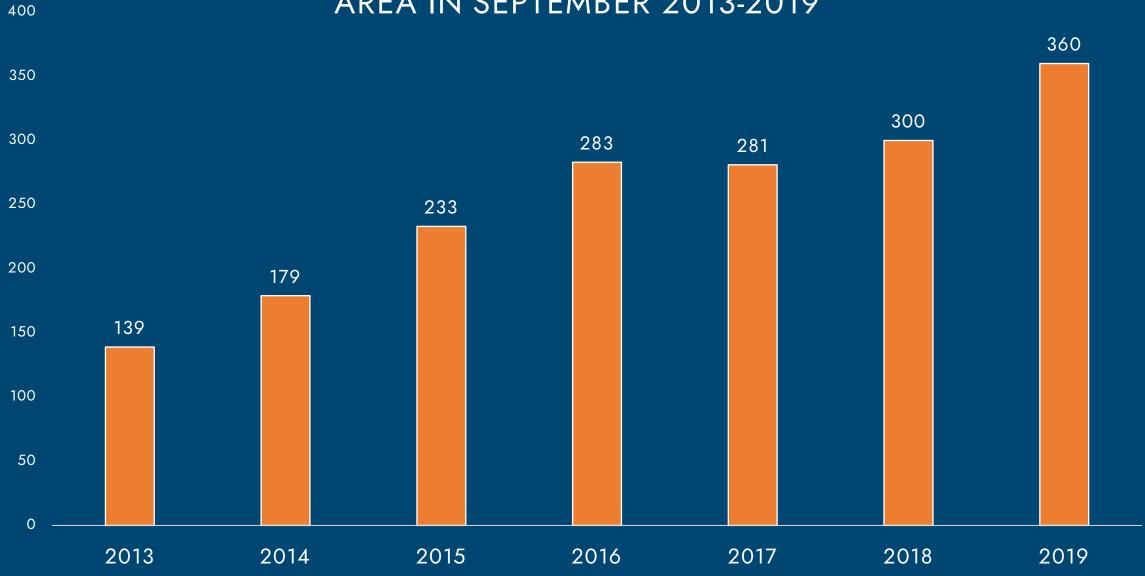
The Polar Code covers the full range of design, construction, equipment, operational, training, search and rescue and environmental protection matters relevant to ships operating in the inhospitable waters of the Arctic.

There are many ways to measure the volume of shipping in a given geographic area.

One way is to count the number of unique ships in a specific area.

This method counts each ship only once even if it enters the geographic area multiple times.

NUMBER OF UNIQUE SHIPS ENTERING THE POLAR CODE AREA IN SEPTEMBER 2013-2019

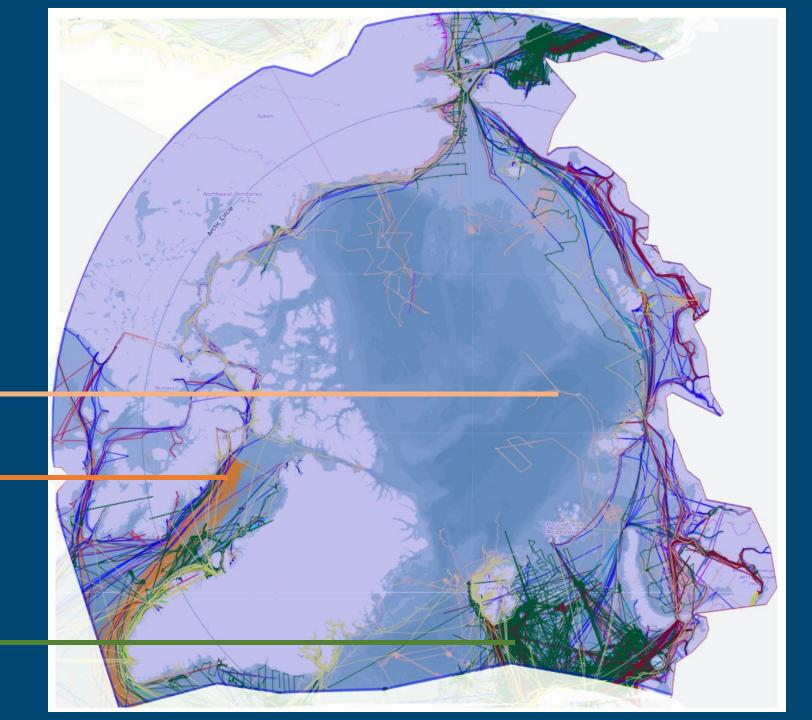


Ship tracks of all ship types in September 2019.

Research vessels

Bulk vessels

Fishing vessels



Shipping in the Arctic has increased in recent years:

1298
UNIQUE SHIPS IN THE ARCTIC POLAR CODE AREA

1628
UNIQUE SHIPS IN THE ARCTIC POLAR CODE AREA



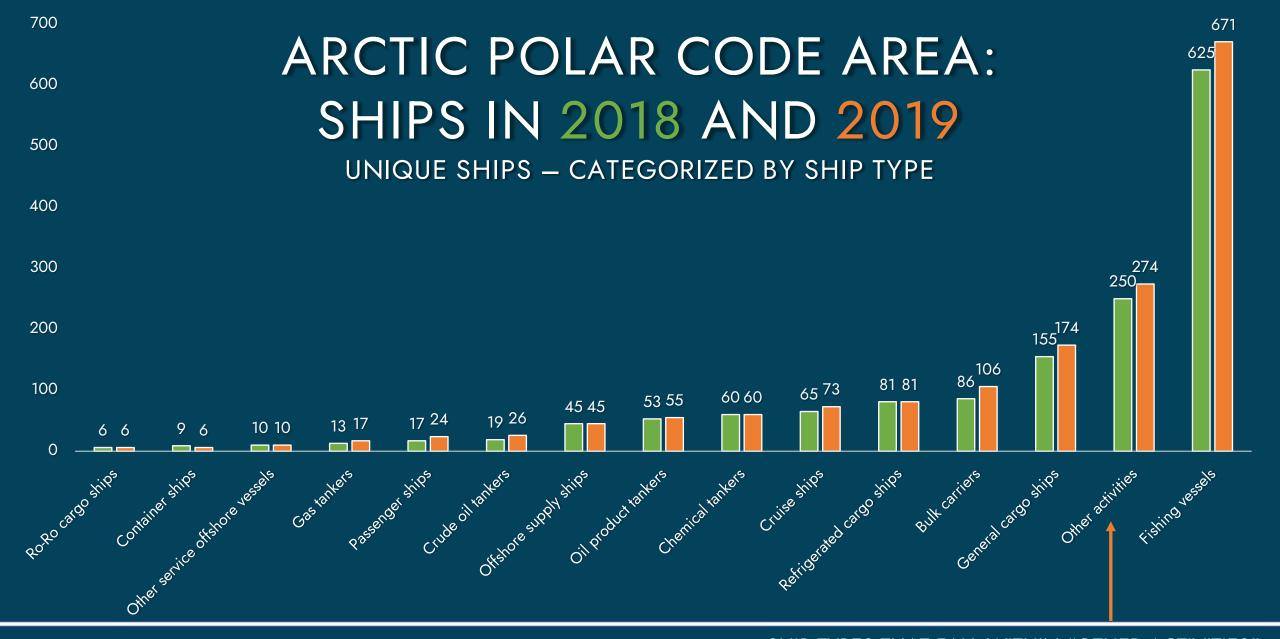
More of these were fishing vessels than any other type.

In 2019

41%

of all ships
that entered the
Arctic Polar Code area
were fishing vessels.



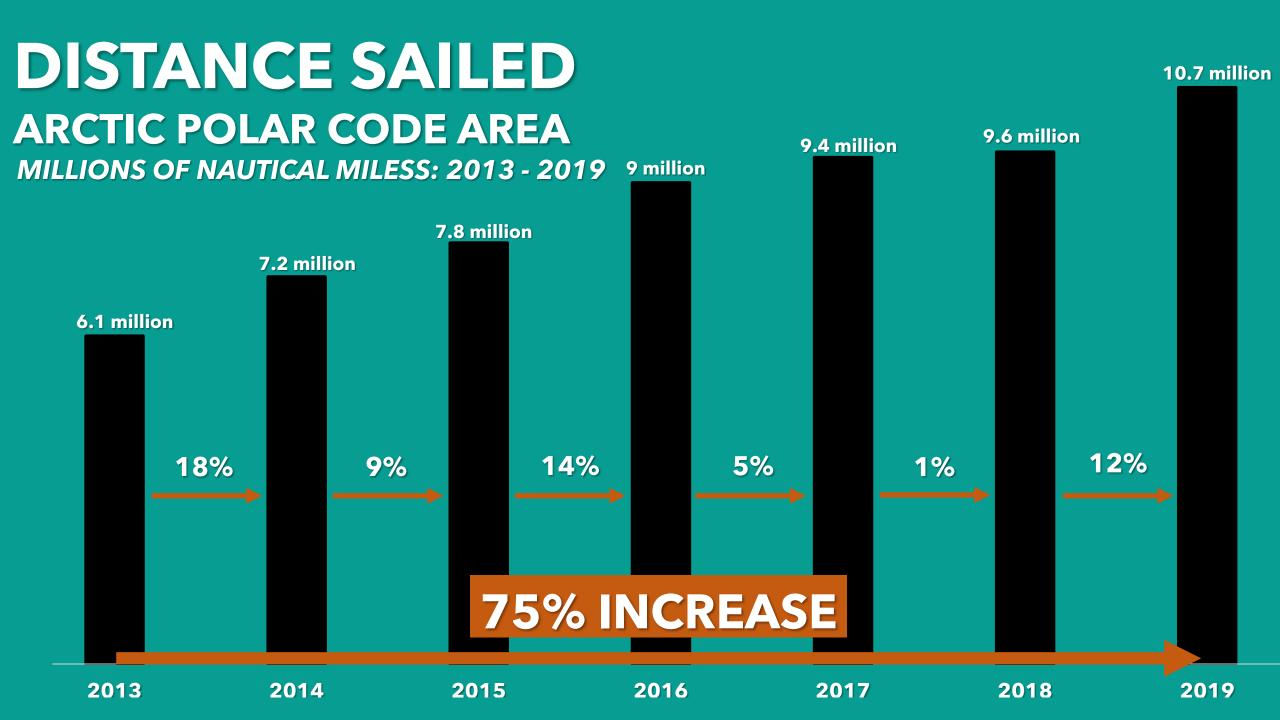


Another way
to measure the
increase in
Arctic
shipping is
"distance
sailed"

Distance sailed is
the aggregated
nautical miles
vessels traveled
in a certain
period of time in
a certain area.

75%

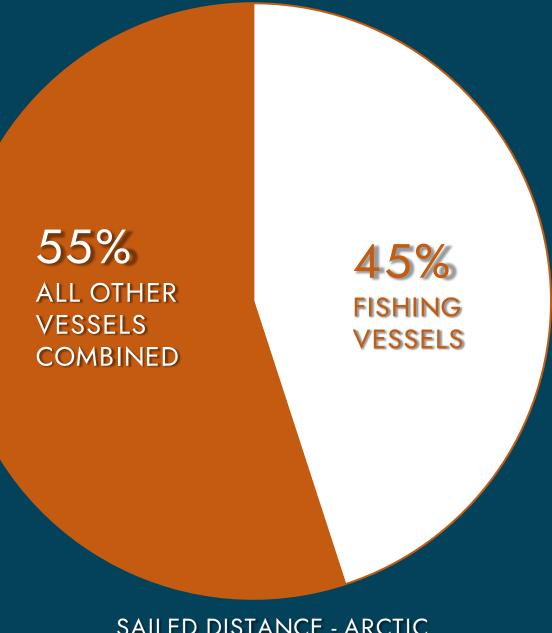
The total distance sailed by all vessels increased by 75% in the Arctic Polar Code area from 2013 to 2019.



The total 2013 distance sailed by all vessels was approximately 6.51 million nautical miles.

In 2019, the total aggregated distance sailed had risen to over 10.7 million nautical miles.

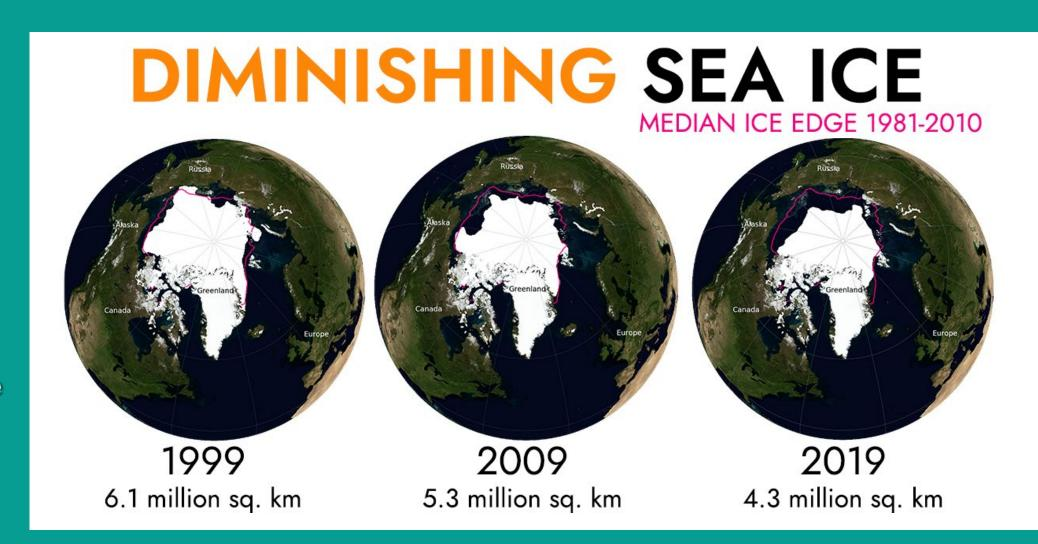
As with unique ships, fishing vessels are dominant.



SAILED DISTANCE - ARCTIC POLAR CODE AREA 2019

THE INCREASE IN SHIPPING COINCIDES WITH DIMINISHING SEA ICE IN THE ARCTIC

The images show the month of September each year. Images from the National Snow and Ice Data Center.



ARCTIC SEA ICE EXTENT

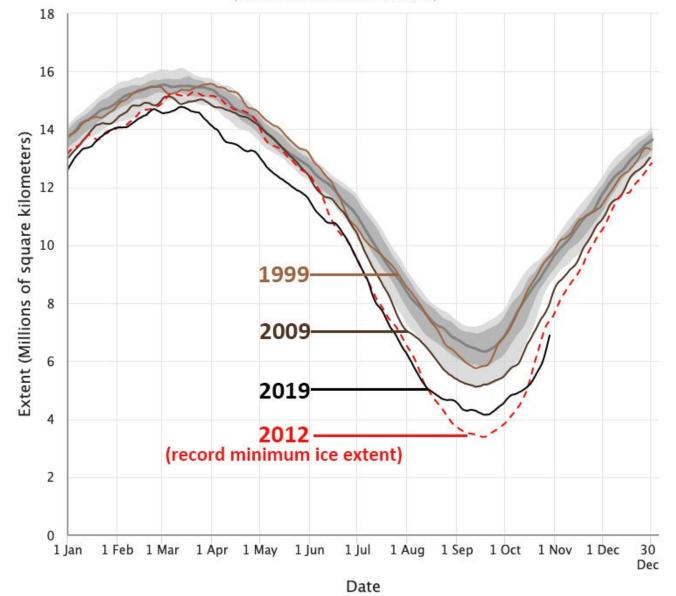
(Area of ocean with at least 15% sea ice)

This graph from the US National Snow and Ice Data Center (NSIDC) shows the Arctic sea ice extent in September.

The graph shows that over the last 10 years, average Arctic sea ice extent is decreasing.



(Area of ocean with at least 15% sea ice)



US National Snow and Ice Data Center (NSIDC)

Natural resource extraction is one activity contributing to an increase in Arctic shipping.

The following example shows an area within the Arctic Polar Code Area experiencing increased activity from iron ore extraction.

BULK CARRIER TRAFFIC

to and from the Mary River Mine Bulk carriers transport cargoes in large quantities, like food grains, ores, coal, and cement.

2013 2019

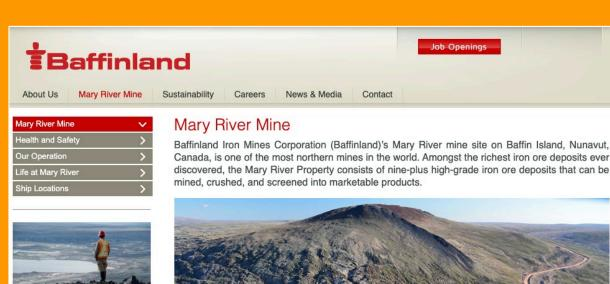




BULK CARRIER TRAFFIC IN 2013 IN THE POLAR CODE AREA WAS VERY LOW. BY 2019 IT HAD

INCREASED
SUBSTANTIALLY.

In 2014, one of the most northern mines in the world opened. It is among the richest iron ore deposits ever discovered. The Mary River Project involves the seasonal shipping of 3,5 million tonnes of iron ore during open water season.

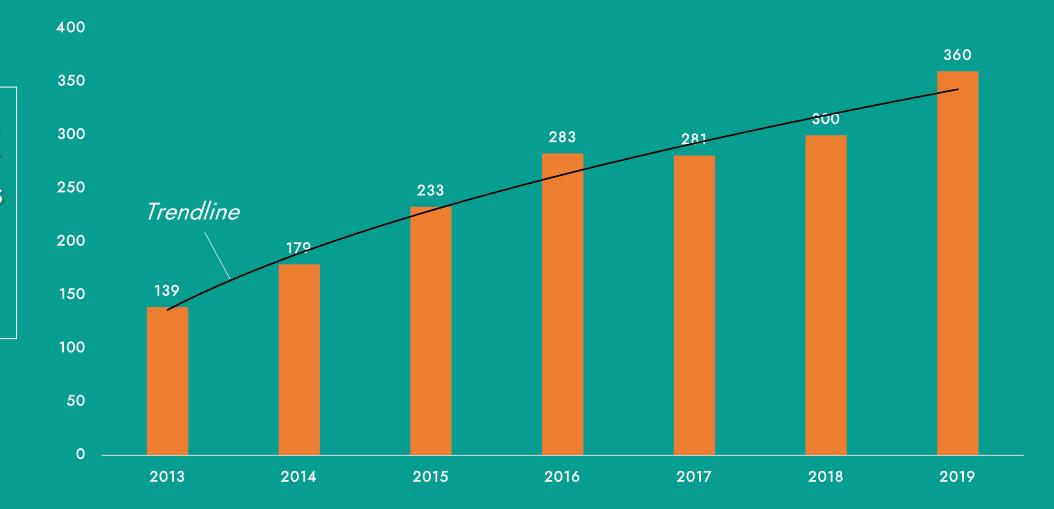


Want to work with Baffinland? Click

BULK CARRIERS IN THE POLAR CODE AREA

The distance sailed by bulk carriers in the Arctic Polar Code Area has risen 160% between 2013 and 2019


The distance is aggregated for all bulk carriers and calculated in millions of nautical miles.



ALL OTHER VESSEL TYPES SHOW A SIMILAR UPWARD TREND

PAME WILL CONTINUE TO MONITOR SHIP TRAFFIC TRENDS.

ASTD DATA CAN SUPPORT THE DEVELOPMENT OF RECOMMENDATIONS TO ENHANCE ARCTIC MARINE SAFETY AND SUPPORT PROTECTION OF PEOPLE AND THE ENVIRONMENT.



ABOUT THIS REPORT

This is the first report generated by PAME's Arctic Ship Status Report (ASSR) Project. The goal of the ASSR Project is to use PAME's Arctic Ship Traffic Data (ASTD) System to highlight topical issues related to shipping in the Arctic. Launched in 2019, the ASTD System is PAME's database for Arctic shipping activities.

More on www.astd.is.

All use of this report is allowed. Please cite as PAME – Arctic Shipping Status Report #1 and provide a hyperlink to this report.

Due to data updates and slight differences in analytical methodologies, the overall number of ships may differ slightly from ASSR to ASSR.

The project gratefully acknowledges funding from the Nordic Council of Ministers.



Editorial revisions made in January 2022.

Sources:

- ASTD: Arctic Ship Traffic Data
- IMO: Shipping in polar waters
- National Snow and Ice Data Center (NSIDC) Sea Ice
- Baffinland: Mary River Mine