



City of Springfield



100 Day Tornado Recovery Update September 9, 2011

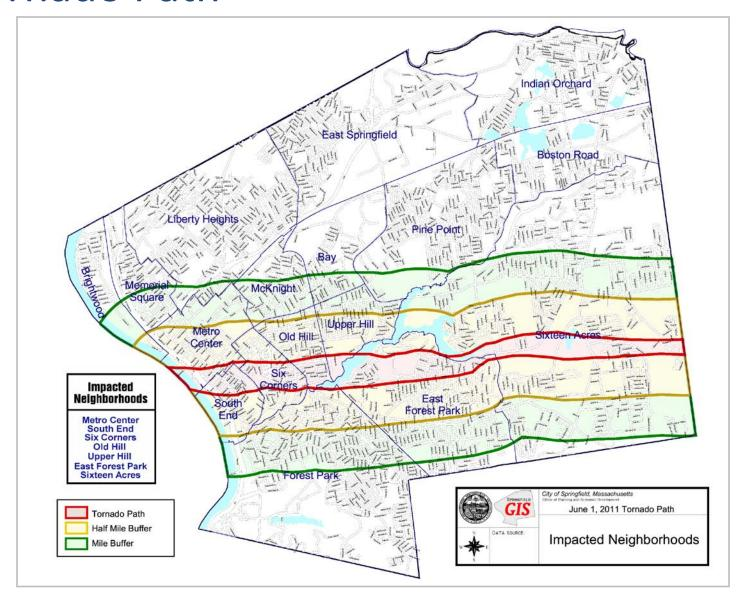
Mayor Domenic J. Sarno
DevelopSpringfield
Springfield Redevelopment Authority

Tornado Overview

- ▶ June 1, 2011 4:37 pm: EF-3 tornado; speeds of up to 160 mph
- ▶ Path: 6.2 miles long and about ¼ mile wide; 7 neighborhoods
- ▶ About 40% of the city's population impacted in first 48 hours
- No loss of life/few injuries in Springfield
- Over 350 people temporarily sheltered at MassMutual Center
- Over 600 structures damaged
- Minimal public safety issues
- Unprecedented community response
- ▶ Federal disaster declaration: June 15, 2011



Tornado Path



The Road to Recovery: Residential

- Damaged properties:
 - ▶ 477 single-family homes
 - ▶ 81 multi-family buildings





The Road to Recovery: Reinvestment

Tornado Impacted Area:

 Commercial and residential building permits issued from June 2 to September 1: 2,698

Construction value of building permits: \$13,064,000



The Road to Recovery: Businesses and Non-Profits

- 87 small businesses/non-profits affected
- 82 re-opened (94%)
- ▶ 13 in temporary or new space
- 5 pending



The Road to Recovery: Public Schools/Facilities

Public schools:

- Brookings Elementary School
- Dryden Veterans Memorial Elementary School
 - Back in session in 3 school days
 - ▶ Reopened in modular facilities on schedule in September

Public facilities:

- South End Community Center
 - Temporary Quarters: Milton Bradley School
 - Permanent Location Pending
- Old First Church and Campanile:
 - Emergency repairs complete
 - Permanent repair assessment underway
- Howard Street School (Zanetti)
 - Building secured, initial assessment complete





The Road to Recovery: Private Educational Facilities

- Springfield College
 - International Hall Rebuilt
 - Now Open/Occupied
- Cathedral High School
 - Rebuilding on-site
 - Temporarily in Wilbraham
- St. Michael's Academy
 - Rebuilding on-site
 - Temporarily at Holy Cross
- Commonwealth Academy (former MacDuffie site)
 - Limited operations
 - Potential January opening



The Road to Recovery: Parks and Parkland

Parks

- Johnny Appleseed Park
- Court Square
- Nathan Bill Park
- Emerson Wight Park
- Gerrish Park
- Shamrock Park
- Leonardo Da Vinci Park
- Harriet Tubman Park
- Ruth Flizabeth Park
- Riverfront Park
- Camp Wilder
- Murray Park
- Murphy Park
- South Branch Parkway
- Veteran's Golf Course
- Status:
 - Clean-up complete, repairs pending
 - FEMA funding requests in process





The Road to Recovery: Public Infrastructure

- Power restored in 72 hours
- 2,217 public way trees removed
- 3,381 trees damaged in public parks
- 147,954 cubic yards of vegetation and debris removed from public ways
- 15,000 cubic yards of construction debris removed from public ways
- Reforestation plan underway



The Road to Recovery: Historic Assets

- 2 local historic districts affected
- 8 historic properties condemned; 2 demolished
- Numerous other historic properties damaged
- Historic "Drill House" part of South End Community Center demolished
- Loss of 200 year-old Heritage Trees
- Status:
 - Grant received for historic tree replacement
 - PreservationMass dedicating "Most Endangered Property" list to TIA
 - Historic preservation to be master plan theme



The Road to Recovery: Rebuild Springfield

Public Private Partnership:

- Springfield Redevelopment Authority
- DevelopSpringfield



- Rebuild Springfield Advisory Committee appointed
- Neighborhoods and stakeholder meetings and listening tours
- Community Rebuilding Fair sponsored by MassMutual: September 28th





The Road to Recovery: Rebuild Springfield

Master Plan/Rebuilding Strategy:

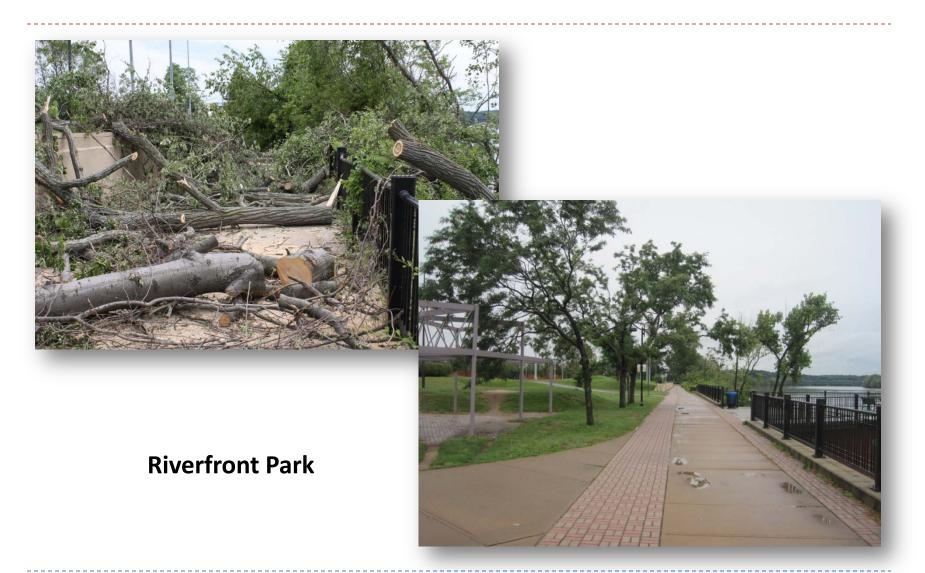
- Opportunity to rebuild better
- Neighborhood by neighborhood approach
- Broad public consensus essential
- Practical and financially feasible implementation plan



Critical Next Steps:

- Secure master planning funds
- Engage experienced consultant
- Complete planning process (year end)
- Continue to work with owners with immediate needs
- Obtain implementation funding







Court Square



Leonardo Da Vinci Park

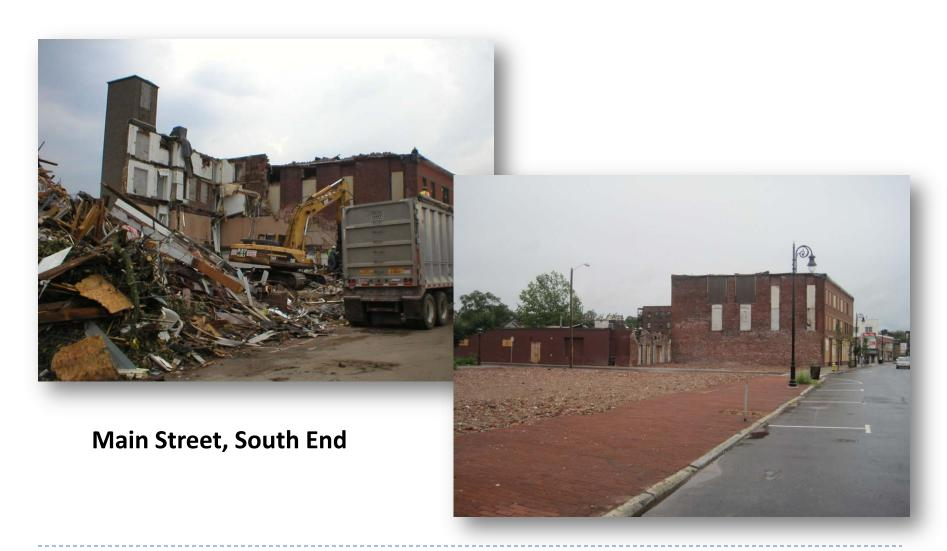




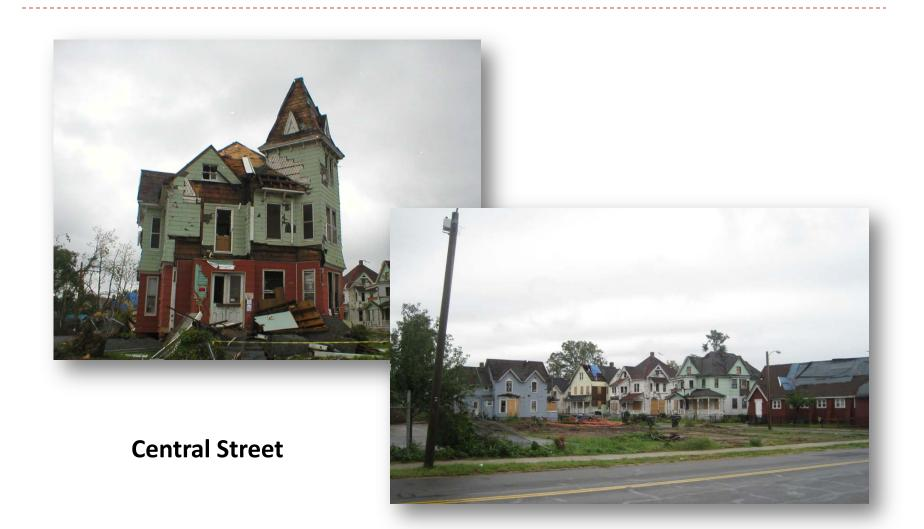

















International Hall Springfield College













Moving Forward: Bigger, Better and Stronger



